Haley & Aldrich, Inc. 465 Medford St. Suite 2200 Boston, MA 02129-1400

> Tel: 617.886.7400 Fax: 617.886.7600 HaleyAldrich.com



29 August 2011 File No. 10063-066

Massachusetts Department of Environmental Protection 205B Lowell Street Wilmington, Massachusetts 01887

Attention: Jack Miano

Subject: W.R. Grace & Co.-Conn.

62 Whittemore Avenue, One Alewife Center, and

134 Alewife Brook Parkway Cambridge, Massachusetts RTNs 3-0277 and 3-3411

Dear Mr. Miano:

On behalf of W.R. Grace & Co.-Conn., we are submitting the Protective Cover Monitoring Plan (PCMP) Inspection Report No. 29. Haley & Aldrich completed the site inspection on 11 August 2011 in accordance with the PCMP, dated March 2006. Results of the inspection are provided in the attached log report. Please contact the undersigned if you have any questions.

Sincerely yours,

HALEY & ALDRICH, INC.

Jennifer L. Sweet, P.E. Senior Engineer

Enclosures

PCMP Inspection Report No. 29

c: PIP Repositories:

W.R. Grace & Co.-Conn Cambridge Main Library North Cambridge Library Cambridge Health Alliance

City Manager, City of Cambridge; Attn: Mr. Robert Healy Cambridge Public Health Department; Attn: Mr. Sam Lipson

 $G:\label{localization} G:\label{localization} G:\label{localization} Inspections \ensuremath{\mbox{No29-Aug2011}\mbox{2011-0829-PCMP}}\ cover\ letter_F. doc$

HA	L	E	Y&	Z
AI.	D	RI		H

PROTECTIVE COVER MONITORING PLAN INSPECTION REPORT

Project Location	62 Wł	Grace & CoConn. nittemore Avenue, One Alewife Center, 134 Alewife Parkway	Report No. Date	29 11 August 2011
Address Client Weather	Camb	ridge, Massachusetts Grace & Co.	Page File No. Temperature	1 of 6 10063-066 80s°
Field Rep.		er Sweet, Dave Croce	Temperature	ous
LSP		R. Kastrinos, P.G., LSP		
1.	Protectiv	e Cover Surface Observations:		
Area 1	1 Condition	s:		
Ye	es No	s Protective Cover in Area 1 observed to be in same co conditions"? If no, describe change(s) in conditions:	•	
	-	Are there bare spots, signs of erosion, or large potholes	in navament? (If y	as attach nhotographs
(Ye	es) No	and figure showing location and extent): Describe erode		
	<u>s</u>	sinkhole has developed in the middle of the parking lot	located on the nort	thern end of the property
	<u>(</u>	see Figure for location and photo). The hole has been of	covered with plast	ic sheeting and the area
	<u>c</u>	coned off. W.R. Grace is conducting non-soil disturbing	g investigations to	determine the cause of
	<u>t</u>	he sinkhole and will fill it in and patch the pavement or	nce the cause has b	een determined.
	_			
Ye	es No I	s there any Asbestos Containing Material (ACM) obser	rved at the ground	surface:
		Other Observations:		
	_			
Area 2	2 Condition	s:		
(V	I	s Protective Cover in Area 2 observed to be in same co	nditions compared	to "baseline
(Ye	es) No	conditions"? If no, describe change(s) in conditions:		
Ye	s (No)	Are there bare spots, signs of erosion? (If yes, attach phextent): Describe eroded area or areas of potholes:		_
		,		
Ye	es No I	s there any Asbestos Containing Material (ACM) obser		surface:
	Other Ob	servations:		
	Guier Ou	501 (uti 0115		

HA	LE	Y&
AI.	DR	ICH

Location

W.R. Grace & Co.-Conn.

Brook Parkway

62 Whittemore Avenue, One Alewife Center, 134 Alewife

PROTECTIVE COVER MONITORING PLAN INSPECTION REPORT

Report No.

11 August 2011

Date

Address Client	Cambridge, Massachusetts W.R. Grace & Co.	Page File No.	2 of 6 10063-066
Weather Field Rep.	Clear Jennifer Sweet, Dave Croce	Temperature	80s°
LSP	John R. Kastrinos, P.G., LSP		
Area 3	3 Conditions:		
Ye	s) No	red to be in same conditions compared s) in conditions:	
Ye	S [(NO)]	n? (If yes, attach photographs and figuals of potholes:	_
Ye	s (No)	aterial (ACM) observed at the ground	
Area 4	Conditions:		
Ye	s) No	red to be in same conditions compared s) in conditions:	
Yes	S [(NO)]	n? (If yes, attach photographs and figures of potholes:	_
Ye	Is there any Asbestos Containing Ma	aterial (ACM) observed at the ground	surface:
	Other Observations:		

HA	LE	Y&
AI.	DR	ICH

Location

W.R. Grace & Co.-Conn.

62 Whittemore Avenue, One Alewife Center, 134 Alewife

PROTECTIVE COVER MONITORING PLAN INSPECTION REPORT

Report No.

11 August 2011

Date

Weather Clear Field Rep. Jenn	R. Grace & Co. ar nifer Sweet, Dave Croce n R. Kastrinos, P.G., LSP	Page File No. Temperature	3 of 6 10063-066 80s°
Area 5 Condition	ons:		
Yes No	Is Protective Cover in Area 5 observed to be in same co- conditions"? If no, describe change(s) in conditions:	_	
Yes No	Are there bare spots, signs of erosion? (If yes, attach pleatent): Describe eroded area or areas of potholes:		
Yes No	Is there any Asbestos Containing Material (ACM) obse		
Area 6 Conditio	Other Observations:		
Yes No	Is Protective Cover in Area 6 observed to be in same co- conditions"? If no, describe change(s) in conditions:	-	
Yes No	Are there bare spots, signs of erosion, or large potholes and figure showing location and extent): Describe erod		
Yes No	Is there any Asbestos Containing Material (ACM) obse	erved at the ground	surface:
	Other Observations:		

HA	LE	Y&
AI.	DR	ICH

Location

W.R. Grace & Co.-Conn.

Brook Parkway

62 Whittemore Avenue, One Alewife Center, 134 Alewife

PROTECTIVE COVER MONITORING PLAN INSPECTION REPORT

Report No.

11 August 2011

Date

Address Client Weather Field Rep LSP	W.R Clea Jenn	abridge, Massachusetts L. Grace & Co. ar ar air air a. R. Kastrinos, P.G., LSP	Page File No. Temperature	4 of 6 10063-066 80s°
A	Area 7 Conditio	ons:		
	Yes No	Is Protective Cover in Area 7 observed to be in same corconditions"? If no, describe change(s) in conditions:	-	
	Yes No	Are there bare spots or signs of erosion? (If yes, attach p and extent): Describe eroded area or areas of potholes: _		_
	Yes No	Is there any Asbestos Containing Material (ACM) obser	ved at the ground s	surface:
		Other Observations:		
P	Area 8 Conditio	ons:		
	Yes No	Is Protective Cover in Area 8 observed to be in same corconditions"? If no, describe change(s) in conditions:	-	
	Yes No	Are there signs of erosion or large potholes in pavement showing location and extent): Describe eroded area or an		
	Yes No	Is there any Asbestos Containing Material (ACM) obser	ved at the ground s	surface:
		Other Observations:		

HA	LE	Y&
AI.	DR'	ICH

Location

Address

W.R. Grace & Co.-Conn.

Cambridge, Massachusetts

Brook Parkway

62 Whittemore Avenue, One Alewife Center, 134 Alewife

PROTECTIVE COVER MONITORING PLAN INSPECTION REPORT

Report No.

11 August 2011

5 of 6

Date

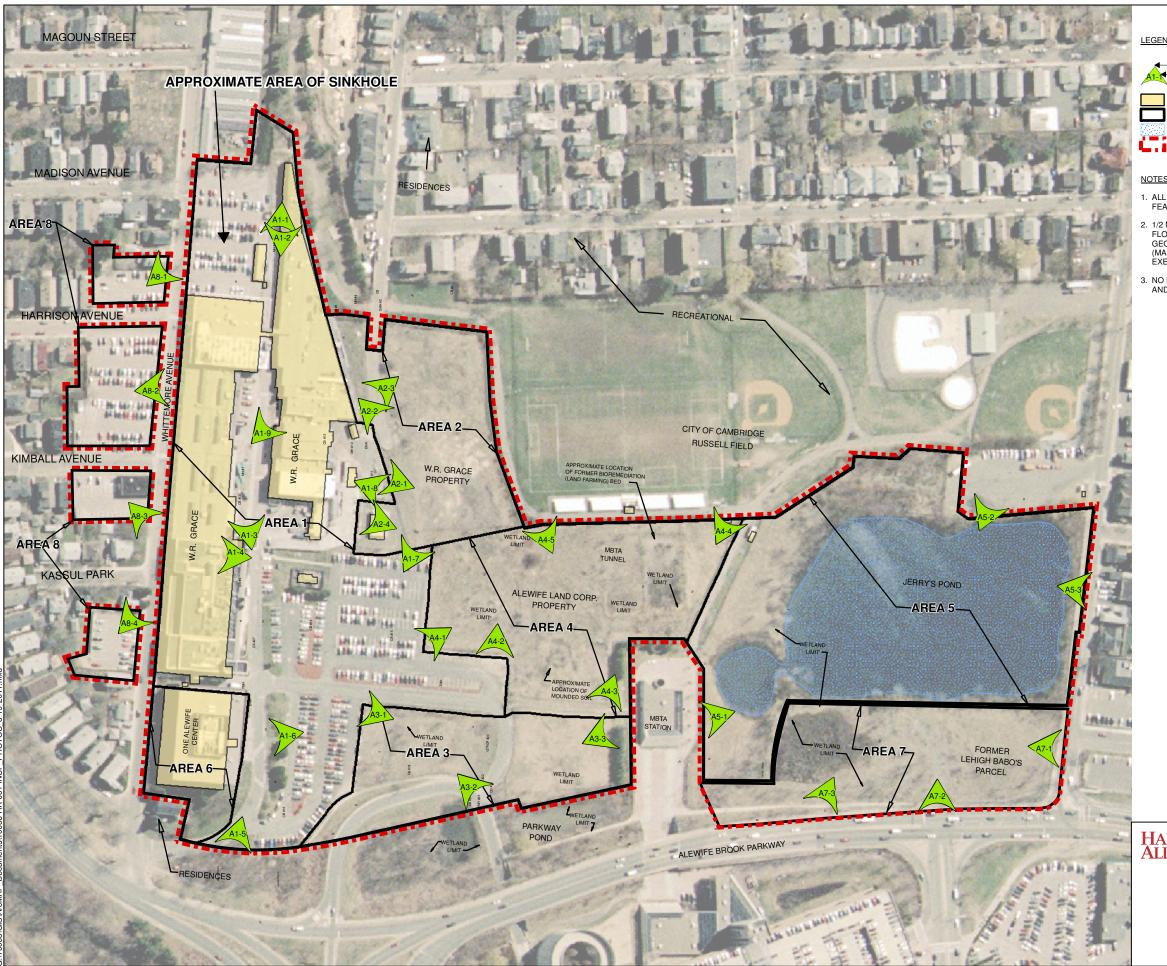
Page

Client Weather	W.R. Grace & Co. Clear	File No. Temperature	10063-066 80s°
Field Rep.	Jennifer Sweet, Dave Croce	•	
LSP	John R. Kastrinos, P.G., LSP		
2.	Interview with Owner Representative		
Na	me of Owner's Representative interviewed: <u>David Croce</u>		
An	y new buildings or structures on the Site? No		
An	y changes in use of the existing buildings? No		
An	y changes in use of un-built areas? No		
An	y evidence of active recreation? No		
An	y current activities that would degrade the Protective Cove	er? <u>No</u>	
An	y evidence of property use for cultivation of fruits and veg	getables for human consumption	1? <u>No</u>
Has	s there been any emergency utility work conducted since t	he last inspection? No	
3.	Maintenance/Repair Actions to be Taken		
Г	Yes No Were there changes in the Protective Cover	r noted during the inspection the	at require actions to be
Ľ	taken to maintain and/or repair the Cover? Area 1 description.	•	
	Area i description.		
4	Other Comments		
4.	Other Comments:		

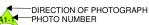
HALEY& ALDRICH

PROTECTIVE COVER MONITORING PLAN INSPECTION REPORT

Project Location	W.R. Grace & CoConn. 62 Whittemore Avenue, One Alewife Center, 134 Alewife	Report No. Date	29 11 August 2011
Address Client Weather	Brook Parkway Cambridge, Massachusetts W.R. Grace & Co. Clear	Page File No. Temperature	6 of 6 10063-066 80s°
Field Rep. LSP	Jennifer Sweet, Dave Croce John R. Kastrinos, P.G., LSP		
ATTACHMENTS: (Check off attachme	 ∑ Figure 1: PCMP – Site Orthophoto ⇒ Photographs (List and note photo location/orienta 	-	
G:\10063\PCMP Inspections	No29-Aug2011\PCMPCHECKLIST-11Aug11.doc	Jenfus wert	



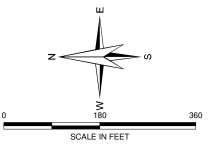
INSPECTION PHOTOGRAPHS



EXISTING STRUCTURE AREA OF INTEREST

EXISTING WATER BODY APPROXIMATE LIMITS OF AUL

- 1. ALL LOCATIONS, DIMENSIONS AND SITE FEATURES ARE APPROXIMATE.
- 2. 1/2 METER RESOLUTION ORTHOPHOTOGRAPHY FLOWN IN 2001 OBTAINED FROM THE OFFICE OF GEOGRAPHIC AND ENVIRONMENTAL INFORMATION (MASSGIS), COMMONWEALTH OF MASSACHUSETTS EXECUTIVE OFFICE OF ENVIRONMENTAL AFFAIRS.
- 3. NO PHOTOGRAPHS WERE TAKEN AT LOCATIONS A2-2 AND A4-2.



HALEY& W.R. GRACE & CO. - CONN.
62 WHITEMORE AVENUE
PROTECTIVE COVER MONITORING PLAN
CAMBRIDGE, MASSACHUSETTS

SITE ORTHOPHOTO

SCALE: AS SHOWN AUGUST 2011





























Area 1 Parking Lot Sinkhole



A2-1





A2-2



A2-3





A2-4



A3-1





A3-2



A3-3





A4-1



A4-2





A4-3



A4-4





A4-5



A5-1





A5-2



A5-3





A7-1



A7-2





A7-3



A8-1





A8-2



A8-3





A8-4