DEPARTMENT OF ENVIRONMENTAL PROTECTION WATERWAYS REGULATION PROGRAM

Notice of License Application pursuant to M. G. L. Chapter 91 Waterways License Application Number W07-2084 Hale Park Trust

NOTIFICATION DATE: October 24, 2007

Public notice is hereby given of the application by Hale Park Trust to reconstruct and maintain an existing seawall at 211-219 Water Street in the municipality of Newburyport in and over flowed and filled tidelands of Merrimack River. The proposed use of the project is to provide shoreline stabilization and is a water dependent project.

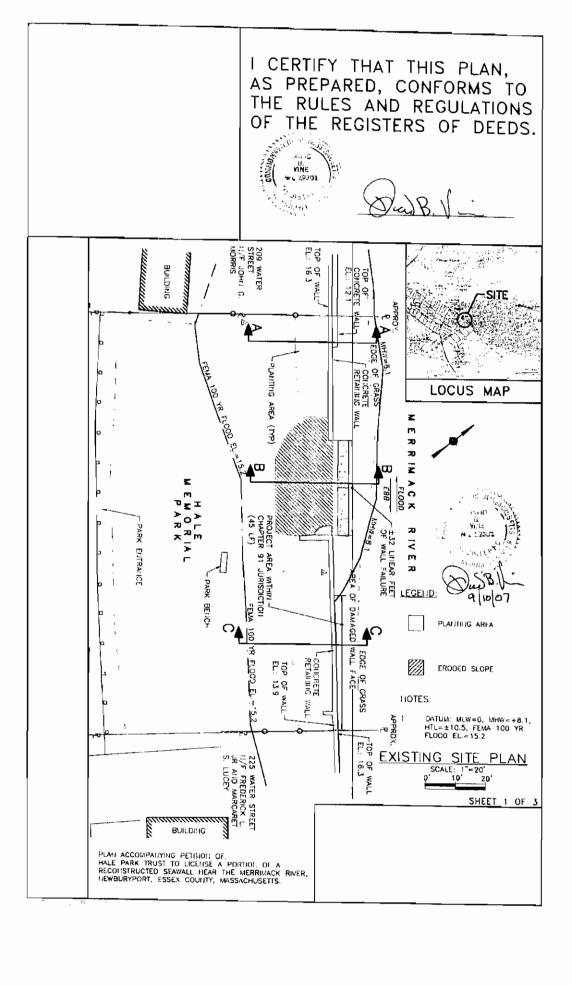
The Department will consider all written comments on this Waterways application received by within 30 days subsequent to the "Notification Date". Failure of any aggrieved person or group of ten citizens or more to submit written comments to the Waterways Regulation Program by the Public Comments Deadline will result in the waiver of any right to an adjudicatory hearing in accordance with 310 CMR 9.13(4)(c).

Additional information regarding this application may be obtained by contacting the Waterways Regulation Program at (617) 292-5500. Project plans and documents for this application are on file with the Waterways Regulation Program for public viewing, by appointment only, at the address below. Written comments must be addressed to: Ben Lynch, Program Chief, WRP, One Winter St., 5th fl., Boston, MA 02108.

RECEIVE L

OCT 1 2007

MEPA



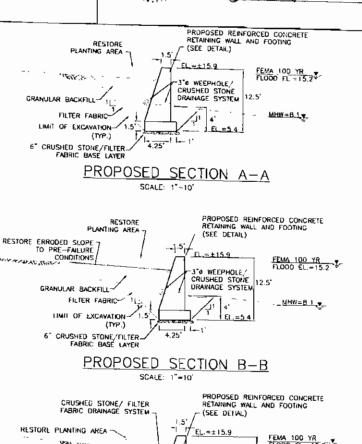
I CERTIFY THAT THIS PLAN, AS PREPARED, CONFORMS TO THE RULES AND REGULATIONS OF THE REGISTERS OF DEEDS. 15076 4 . 293UZ CONTENTS REIHFORCED COLICRETE SEAWALL PLANTING AREA -EXISTING GRADE-- COLICRETE WALL MHW=8.1 ▼ EXISTING SECTION A-A SCALE: 1"= 20" EXISTILIG GRADE ±32' LONG DAMAGED -ERODED SLOPE WALL SECTION : PREVIOUS FEMA 100 YR ▼ FLOOD EL.=15.2 = ZUZIUJIK, WALL LOCATION -MHW=8.1 ____ EXISTING SECTION B-B SCALE: 1"=20" PLATITILG AREA --REINFORCED CONCRETE SEAWALL EXISTING GRADE FEMA 100 YR ▼ FLOOD EL.=152 = "THE STATE OF THE -DAMAGED WALL FACE MHW=8.1 ▼ EXISTING SECTION C-C POISTER SCALE 1"=20" SHEET 2 OF 3

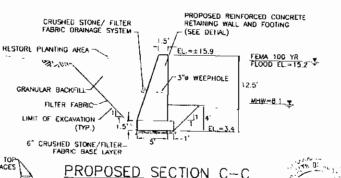
edination with the second of the second

I CERTIFY THAT THIS PLAN, AS PREPARED, CONFORMS TO THE RULES AND REGULATIONS OF THE REGISTERS OF DEEDS.



DWB.V.





CHAMFER TOP SURFACES

PROPOSED SECTION C-C

SCALE: 1"=10"

SCALE: 1"=10"

SCALE: 1"=10"

SCALE: 1"=10"

FROPOSED SECTION C-C

SCALE: 1"=10"

SCALE: 1"=10"

FROPOSED SECTION C-C

SCALE: 1"=10"

SCALE: 1"=10"

FROPOSED SECTION C-C

SCALE: 1"=10"

SCALE: 1"=10"

SCALE: 1"=10"

FROPOSED DETAIL

O' 5' 10"

and the second of the second

SCALE: 1"=B"

0, 2, 10,

COSTE SONAL ENGLANDS

DAMO

SHEET 3 OF 3