RECEIVEL OCT 6 2006

DEP Waterways Regulation Program Notice of License Application pursuant to MGL Chapter 91 Application No W06-1748D

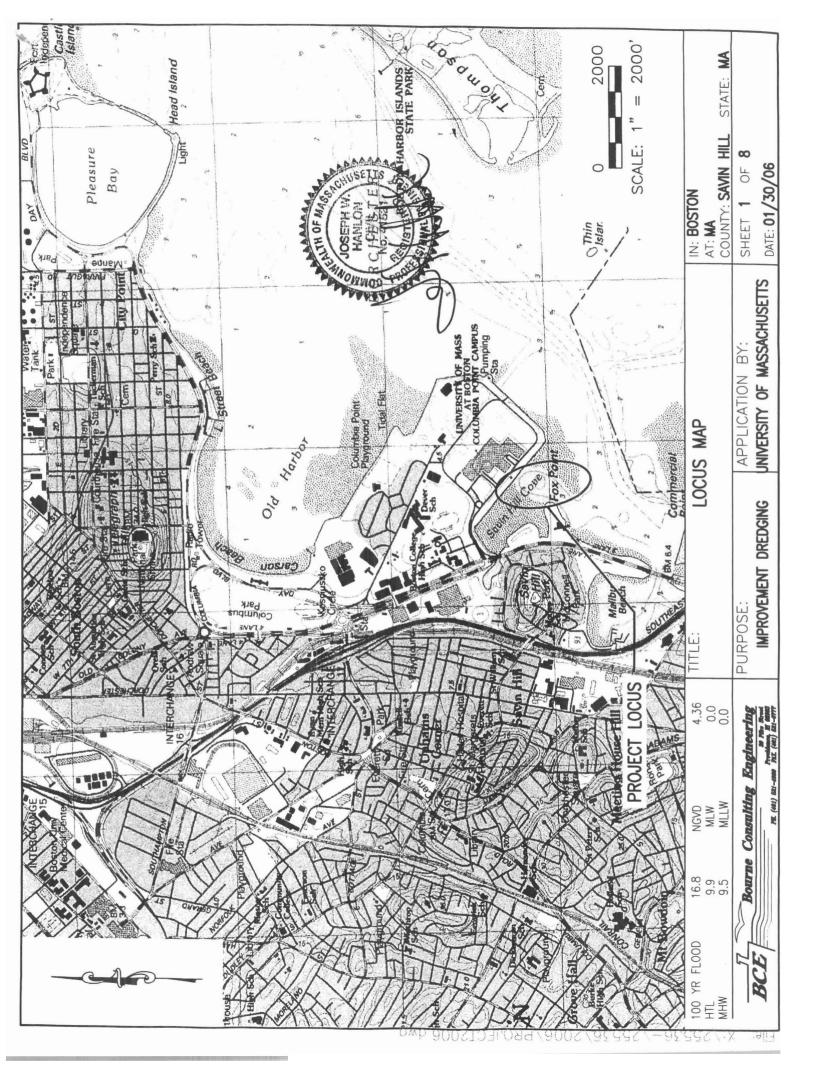
MEPA

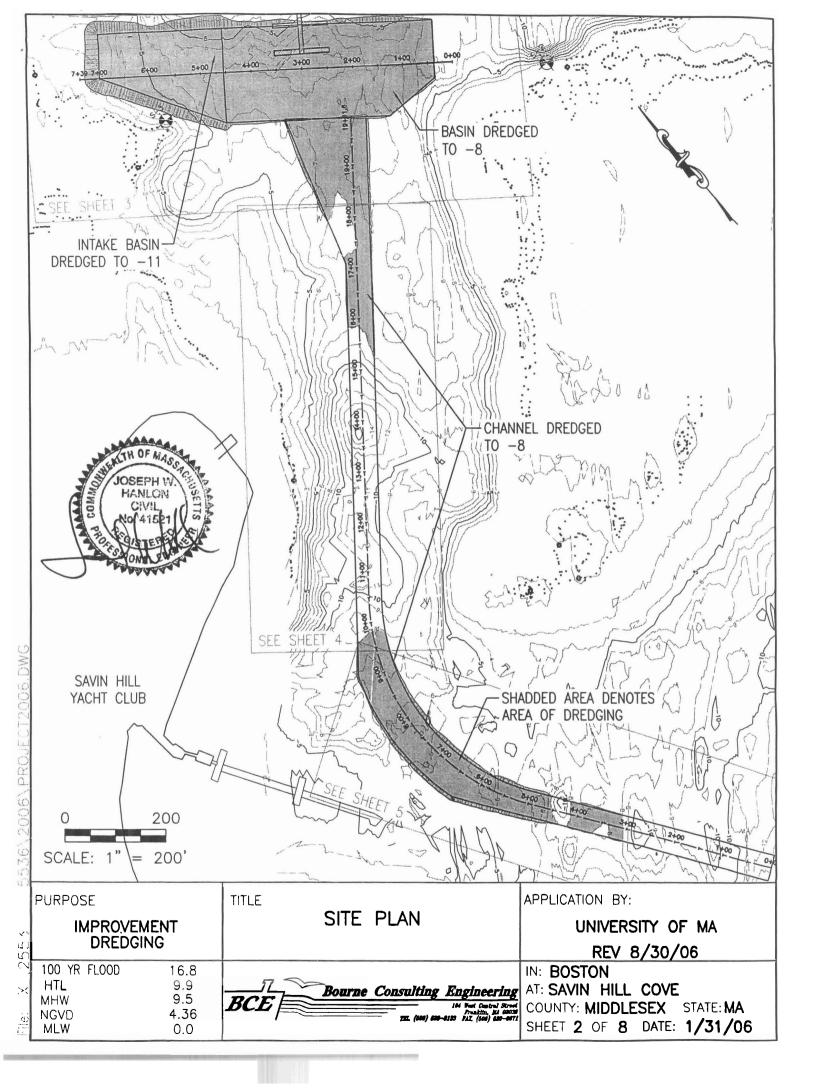
Notification Date October 7, 2006

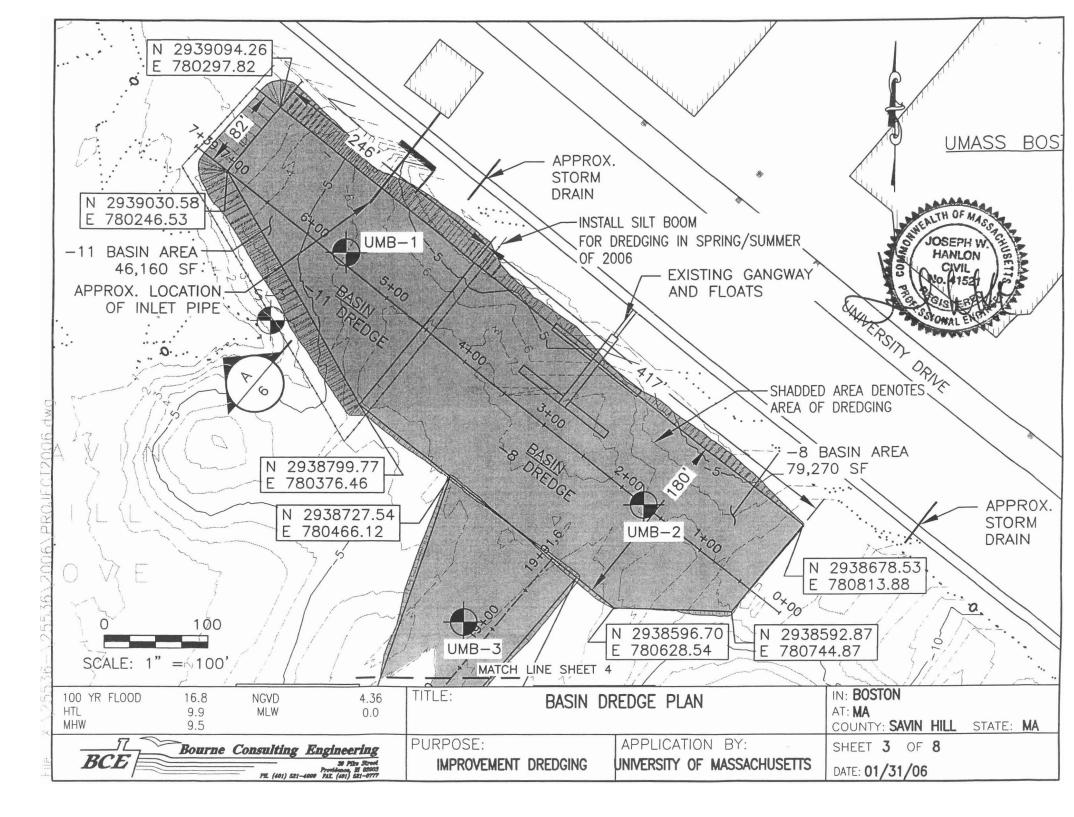
Public notice is given of the application by the University of Massachusetts- Boston to dredge approximately 24,850 cubic yards of material at 100 Morrissey Boulevard, Fox Point Berthing Facility in the municipality of Boston, in flowed tidelands of Savin Hill Cove. The proposed project is to provide adequate depth for navigation and for the removal of sediment within the area of the cooling plant intake structure and is a water dependent project.

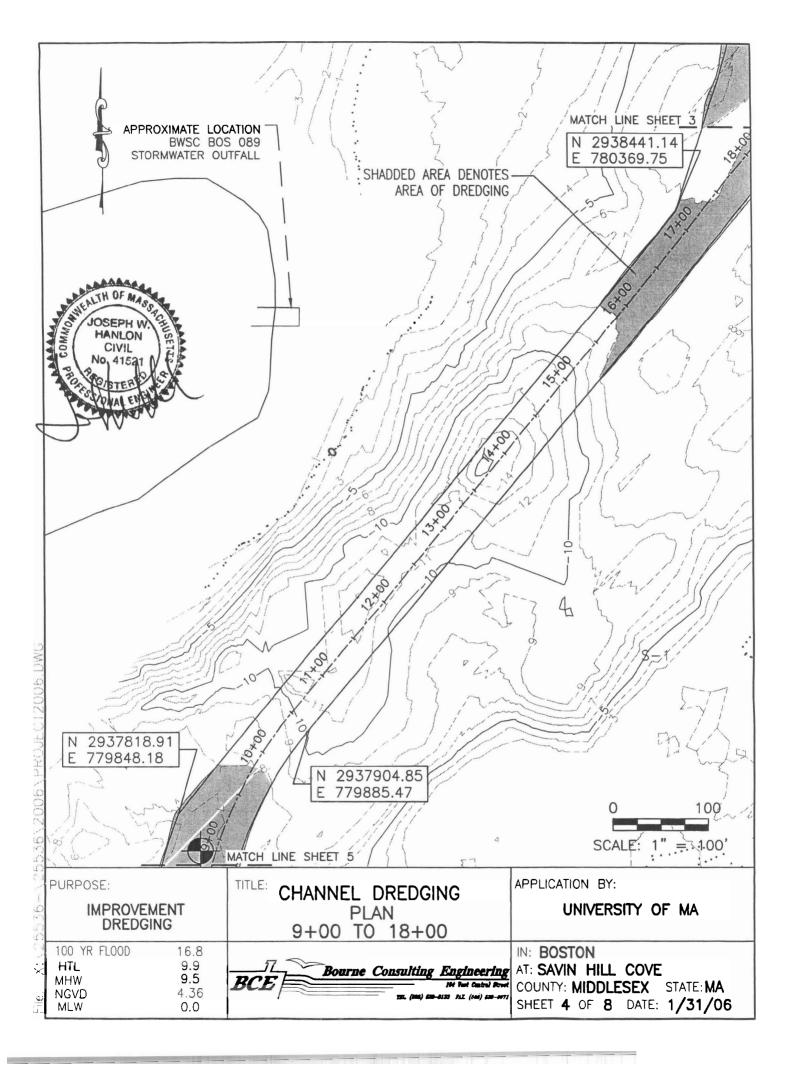
The Department will consider all written comments on this Waterways application received within 15 days subsequent to the notification date. Failure of any aggrieved person or group of ten citizens or more to submit written copies written comments to the Waterways Regulation Program by the Public Comments Deadline will result in the waiver of any right in adjudicatory hearing in accordance with 310 CMR9.13(4)(c) Winter Street, Boston, MA 02108, and must reference Transmittal Number W 062418.

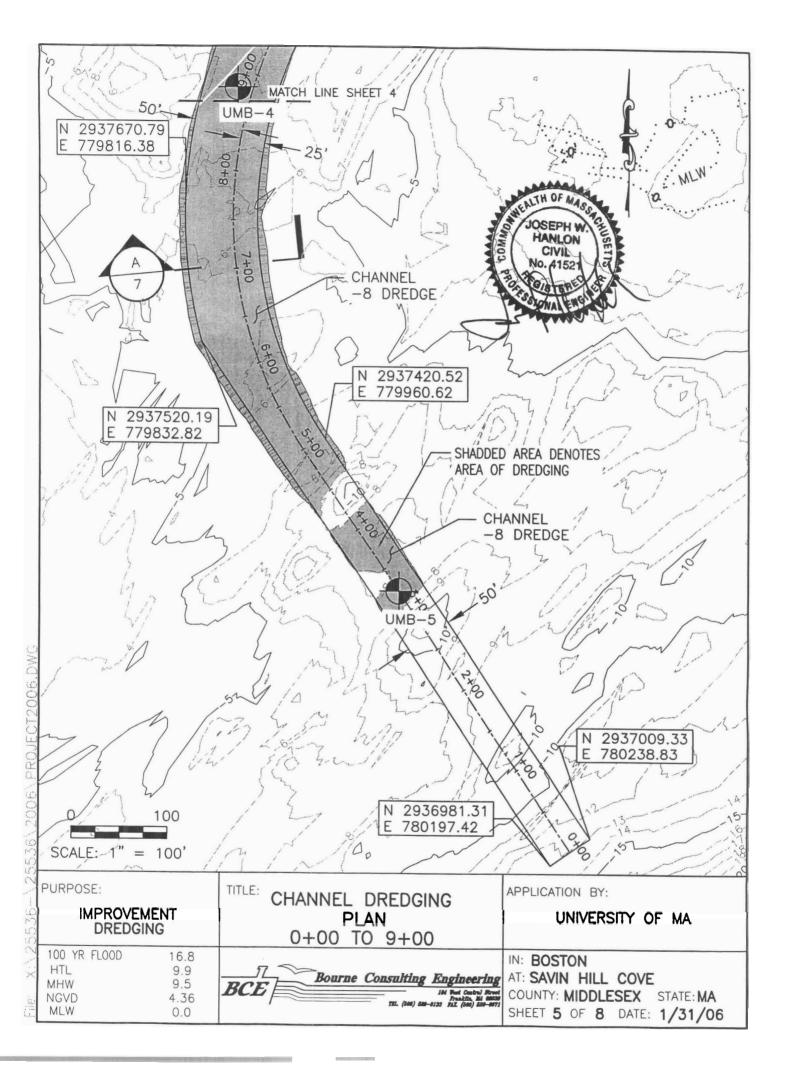
Additional information regarding this application may be obtained by contacting the Waterways Regulation Program at (617) 292-5500. Project plans and documents for this application are on file with the Waterways Regulation Program for public viewing, by appointment only, at the address below. Written comments must be addressed to Ben Lynch, Program Chief, WRP, One Winter Street, 6th Floor, Boston MA 02108

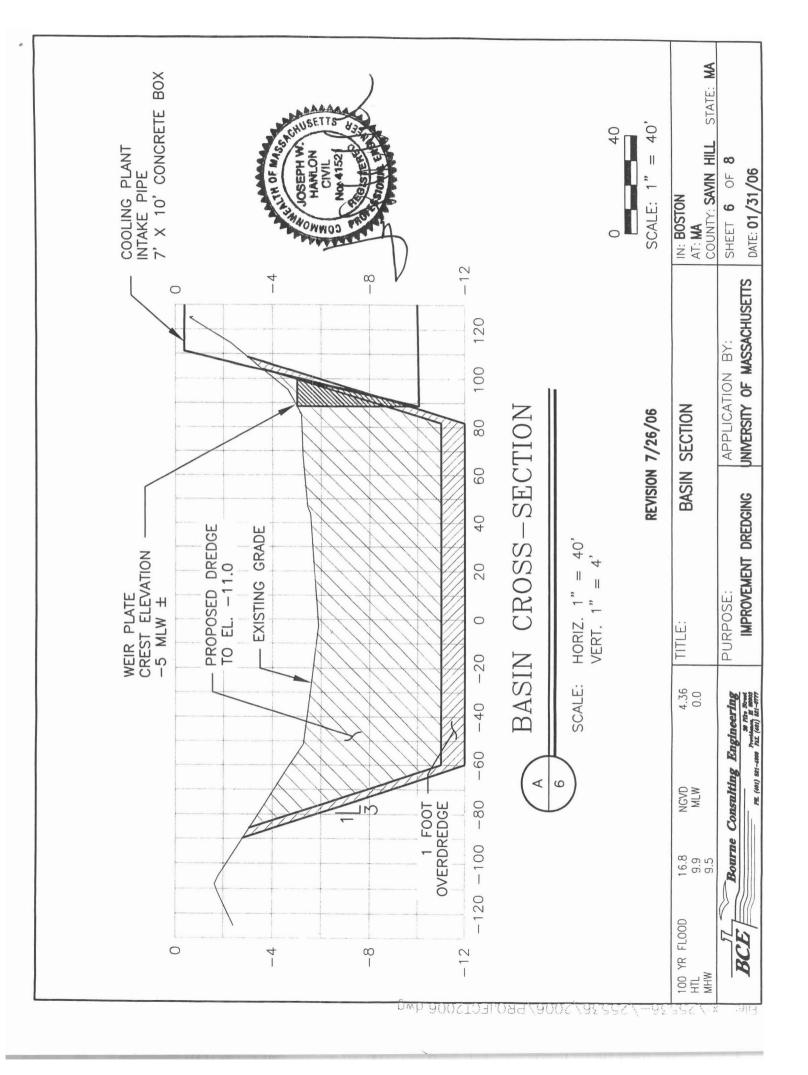


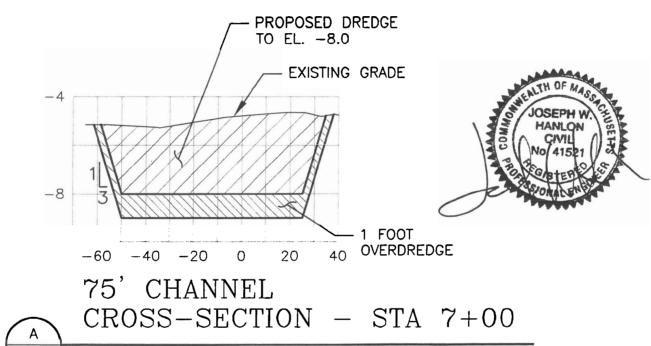












SCALE: HORIZ. 1" = 40'VERT. 1" = 4'

> 0 40 SCALE: 1" = 40'

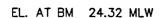
× 255	100 YR FLOOD HTL MHW	16.8 9.9 9.5	NGVD MLW	4 .36 0.0	TITLE: CHANNE	L SECTION	IN: BOSTON AT: MA COUNTY: SAVIN HILL STATE: MA
1	7 PCE	Bourne		Engineering	PURPOSE:	APPLICATION BY:	SHEET 7 OF 8
1	BCE		72. (401) EST-	SF Pilv Street Providence, H 62905 AND RIZ (AAS) SEI-6777	IMPROVEMENT DREDGING	UNIVERSITY OF MASSACHUSETTS	DATE: 01/31/06

NOTES:

- 1. HYDROGRAPHIC DATA SHOWN HEREON WAS COLLECTED ON FEBRUARY 20, 2004 BY BOURNE CONSULTING ENGINEERING AND CAN ONLY REFLECT CONDITIONS AS THEY EXISTED DURING THE TIME OF THE SURVEY.
- 2. UPLAND FEATURES AND BENCHMARK WERE TAKEN FROM AN UNTITLED PLAN PREPARED BY SCHOFIELD BROTHERS OF NEW ENGLAND INC., PROVIDED ELECTRONICALLY.
- 3. SOUNDINGS AND ELEVATIONS ARE SHOWN IN FEET AND TENTHS BASED ON A MEAN LOW WATER DATUM. POSITIVE VALUES REPRESENT DEPTH ABOVE THAT SAME PLANE.
- 4. DREDGE AREAS SHOWN ARE TO EL. -8 OR -11, AS NOTED, WITH SIDE SLOPES TO MEET EXISTING GRADE AT 1V:3H SLOPE, WITH A 1 FOOT OVERDREDGE.

DREDGE VOLUMES:

LOCATION	PROPOSED DREDGE (CY)	1' OVER- DREDGE (CY)	DREDGE AREA (SF)
11' BASIN	7,400	1,190	46,200
8' BASIN	4,460	2,660	79,300
8' CHANNEL	5,755	3,380	105,600
TOTAL:	17,615	7,230	231,100



100 YR FLOOD +16.8 HTL+9.6 MHW+9.5 NGVD+4.8 MLW+0.0 MLLW-0.3



K	100 YR FLOOD HTL MHW	16.8 9.9	NGVD MLW	4.36 0.0	TITLE: NOTES		IN: BOSTON AT: MA	
×	MHW	9.5	MLLW	0.0			COUNTY: SAVIN HILL STATE: N	IA
	7	Bourne	Consulting .	Engineering	PURPOSE:	APPLICATION BY:	SHEET 8 OF 8	
116	BCE			39 File Street Previdence El 62903 609 PLI (401) 651-0777	IMPROVEMENT DREDGING	UNIVERSITY OF MASSACHUSETTS	DATE: 01/31/06	