DEPARTMENT OF ENVIRONMENTAL PROTECTION WATERWAYS REGULATION PROGRAM

Notice of License Application pursuant to M. G. L. Chapter 91 Waterways License Application Number W07-1984 City of Newburyport

NOTIFICATION DATE: June 20, 2007

Public notice is hereby given of the application by City of Newburyport to construct and maintain a pedestrian walkway beneath the Route 1 Bridge in the municipality of Newburyport in and over filled tidelands of the Merrimack River. The proposed use of the project is to provide public access to the waterfront and is a water dependent project.

The Department will consider all written comments on this Waterways application received by within 30 days subsequent to the "Notification Date". Failure of any aggrieved person or group of ten citizens or more to submit written comments to the Waterways Regulation Program by the Public Comments Deadline will result in the waiver of any right to an adjudicatory hearing in accordance with 310 CMR 9.13(4)(c).

Additional information regarding this application may be obtained by contacting the Waterways Regulation Program at (617) 292-5500. Project plans and documents for this application are on file with the Waterways Regulation Program for public viewing, by appointment only, at the address below. Written comments must be addressed to: Ben Lynch, Program Chief, WRP, One Winter St., 5th fl., Boston, MA 02108.

Pursuant to 310 CMR 9.13(1)(a), the Applicant is also required to concurrently provide this notification, along with a copy of the project site plans submitted with the Waterways License Application, to the appropriate municipal officials, regulatory agencies and abutters to the project for their review and comment (see Notification mailing list attached). The applicant shall send the notice of license or permit application by Certified mail to the attached list, abutters and notify the Department when completed.

Mailing List: Notice of License Application pursuant to M. G. L. Chapter 91

Mayor and City Council, City of Newburyport Newburyport Planning Board Newburyport Conservation Commission Newburyport Zoning Board Newburyport Harbormaster

Coastal Zone Management 251 Causeway Street, Suite 800 Boston, MA 02114 DCR/Ocean Sanctuaries 251 Causeway Street Boston, MA 02114 Attn: Mike Gildesgame

Massachusetts Environmental Policy Act (MEPA) File # 100 Cambridge Street, Suite 900 Boston, MA 02114

Division of Fish & Wildlife and Law Enforcement Field Headquarters 1 Rabbit Hill Road Westborough, MA 01581 Attn: Tom French

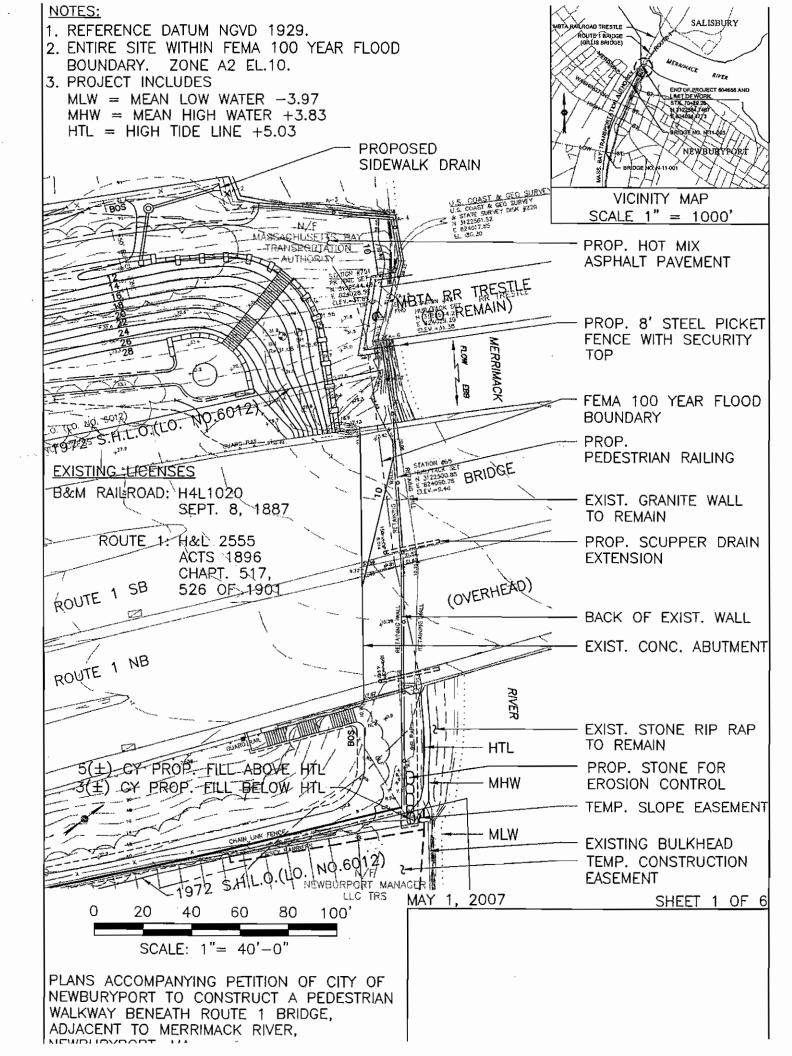
Division of Marine Fisheries Annisquam River Marine Fisheries Field Station 30 Emerson Avenue Gloucester, MA 01930

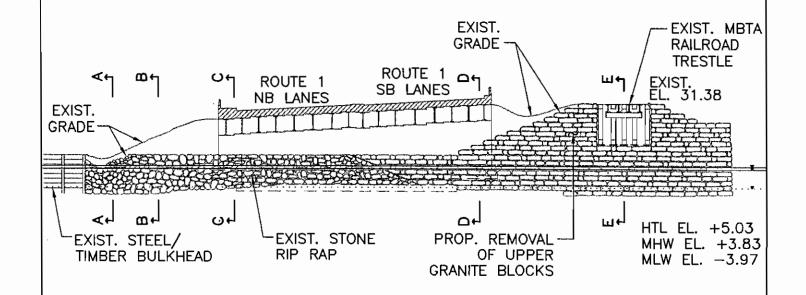
Massachusetts Historical Commission 220 Morrissey Blvd., Columbia Point Boston, MA 02125

Army Corps of Engineers New England Division 696 Virginia Road Concord, MA 01742-2751

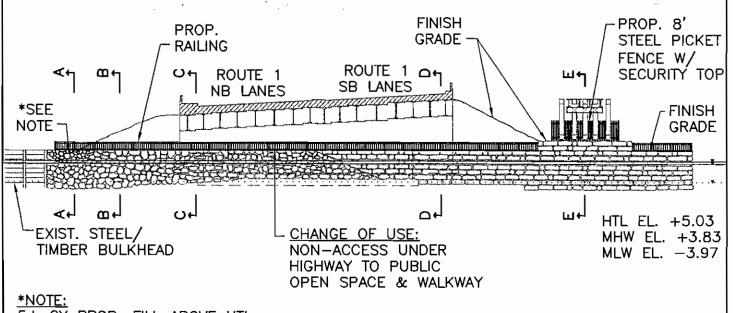
Abutters – For Chapter 91 purposes, an abutter is defined as the owner of land that shares a common boundary or corner with a project site, as well as the owner of land that lies within 50' across a waterbody from such site, see 310 CMR 9.02.

WRP Files'



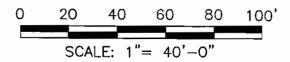


EXISTING SOUTH ABUTMENT ELEVATION

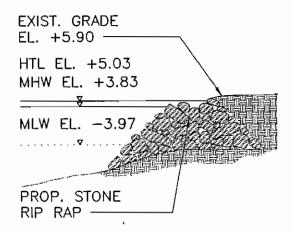


5± CY PROP. FILL ABOVE HTL 3± CY PROP. FILL BELOW HTL

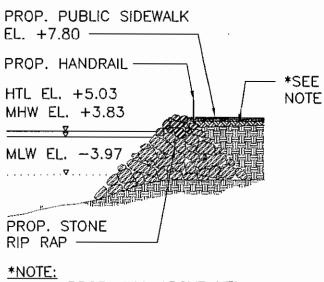
PROPOSED SOUTH ABUTMENT ELEVATION



PLANS ACCOMPANYING PETITION OF CITY OF NEWBURYPORT TO CONSTRUCT A PEDESTRIAN WALKWAY BENEATH ROUTE 1 BRIDGE, ADJACENT TO MERRIMACK RIVER. NEWBURYPORT, MA.

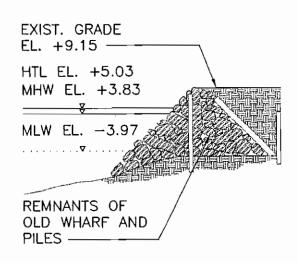


EXISTING SECTION A-A

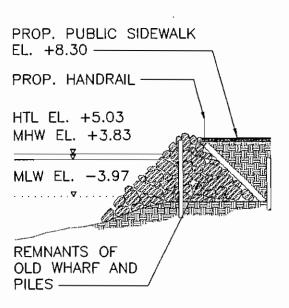


*NOTE:
5± CY PROP. FILL ABOVE HTL
3± CY PROP. FILL BELOW HTL

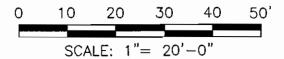
PROPOSED SECTION A-A



EXISTING SECTION B-B



PROPOSED SECTION B-B

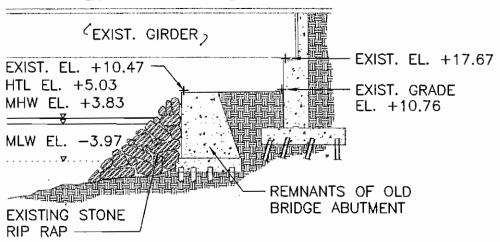


PLANS ACCOMPANYING PETITION OF CITY OF NEWBURYPORT TO CONSTRUCT A PEDESTRIAN WALKWAY BENEATH ROUTE 1 BRIDGE, ADJACENT TO MERRIMACK RIVER, NEWBURYPORT, MA.

LIXV 4 0007

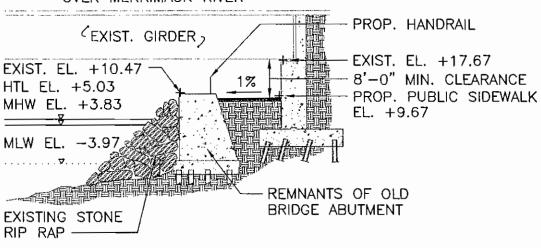
מוודרד ז מד נ

ROUTE 1 BRIDGE OVER MERRIMACK RIVER

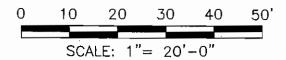


EXISTING SECTION C-C

ROUTE 1 BRIDGE OVER MERRIMACK RIVER



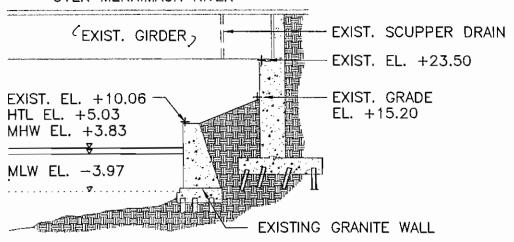
PROPOSED SECTION C-C



PLANS ACCOMPANYING PETITION OF CITY OF NEWBURYPORT TO CONSTRUCT A PEDESTRIAN WALKWAY BENEATH ROUTE 1 BRIDGE, ADJACENT TO MERRIMACK RIVER, NEWBURYPORT, MA.

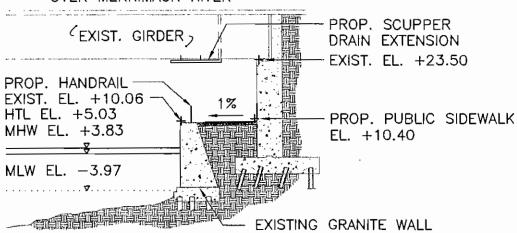
MAY 1 2007

ROUTE 1 BRIDGE OVER MERRIMACK RIVER



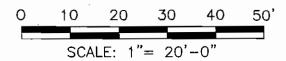
EXISTING SECTION D-D

ROUTE 1 BRIDGE OVER MERRIMACK RIVER

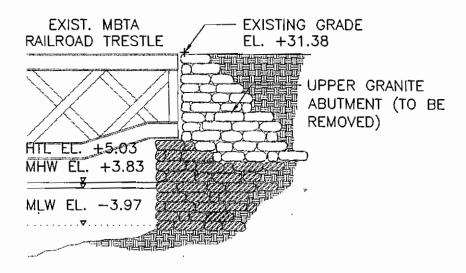


PROPOSED SECTION D-D

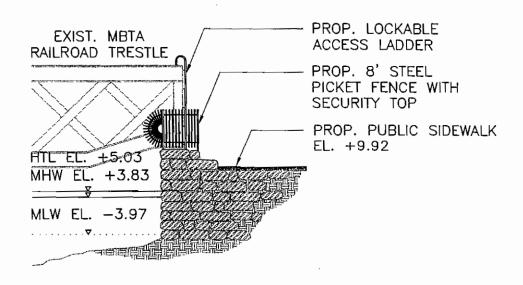
. .



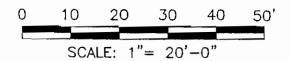
PLANS ACCOMPANYING PETITION OF CITY OF NEWBURYPORT TO CONSTRUCT A PEDESTRIAN WALKWAY BENEATH ROUTE 1 BRIDGE, ADJACENT TO MERRIMACK RIVER, NEWBURYPORT, MA.



EXISTING SECTION E-E



PROPOSED SECTION E-E



PLANS ACCOMPANYING PETITION OF CITY OF NEWBURYPORT TO CONSTRUCT A PEDESTRIAN WALKWAY BENEATH ROUTE 1 BRIDGE, ADJACENT TO MERRIMACK RIVER, NEWBURYPORT, MA.