
KAIROS ENVIRONMENTAL, INC. P.O. BOX 1088 NEWBURYPORT MA 01950

PH. 978-388-6566 Fax. 978 388-3626



April 27, 2007

LETTER OF TRANSMITTAL

TO: Municipal Officials & Abutters of 4 Jefferson Street

RE: WATERWAYS LICENSE APPLICATION W07-1955

PURSUANT TO 310 CMR 9.13(1)(a), THE APPLICANT LISTED ABOVE IS REQUIRED TO PROVIDE THIS NOTIFICATION, ALONG WITH A COPY OF THE PROJECT SITE PLANS TO THE APPROPRIATE MUNICIPAL OFFICALS, REGULATORY AGENCIES AND ABUTTERS FOR THEIR REVIEW AND COMMENT; THEREFORE, AS REPRESENTATIVE FOR THE APPLICANT, WE ARE FORWARDING THE FOLLOWING:

DEPARTMENT OF ENVIRONMENTAL PROTECTION WATERWAYS REGULATION PROGRAM

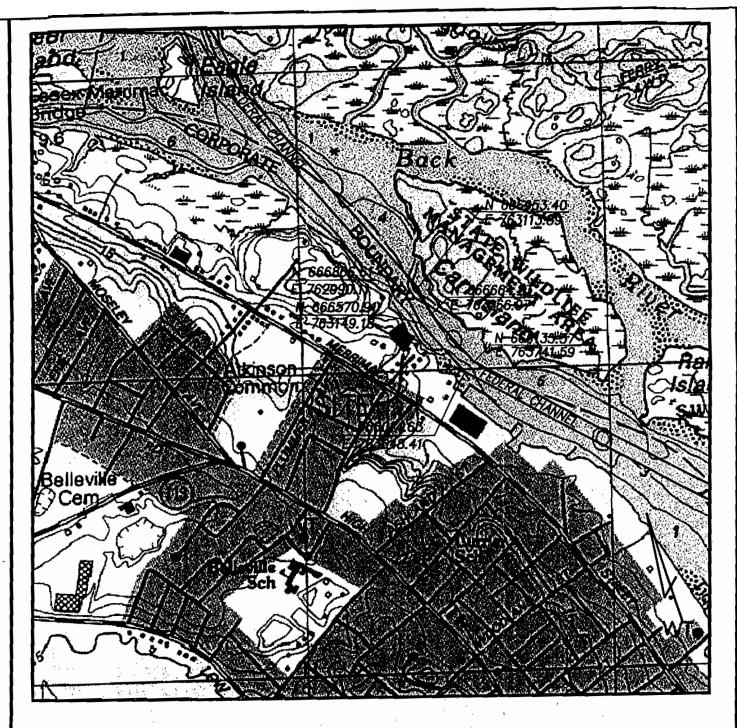
Notice of License Application pursuant to M. G. L. Chapter 91 Waterways License Application Number W07-1955 Emmett Horgan

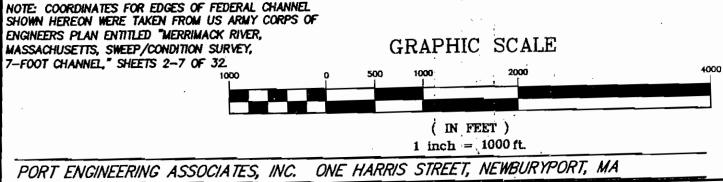
NOTIFICATION DATE: May 13, 2007

Public notice is hereby given of the application by Emmett Horgan to construct and maintain a pier, gangway and bottom-anchored floats at 4 Jefferson Street in the municipality of Newburyport in and over flowed tidelands of the Merrimack River. The proposed use of the project is to provide docking and boating access to navigable waters and is a water dependent project.

The Department will consider all written comments on this Waterways application received by within 30 days subsequent to the "Notification Date". Failure of any aggrieved person or group of ten citizens or more to submit written comments to the Waterways Regulation Program by the Public Comments Deadline will result in the waiver of any right to an adjudicatory hearing in accordance with 310 CMR 9.13(4)(c).

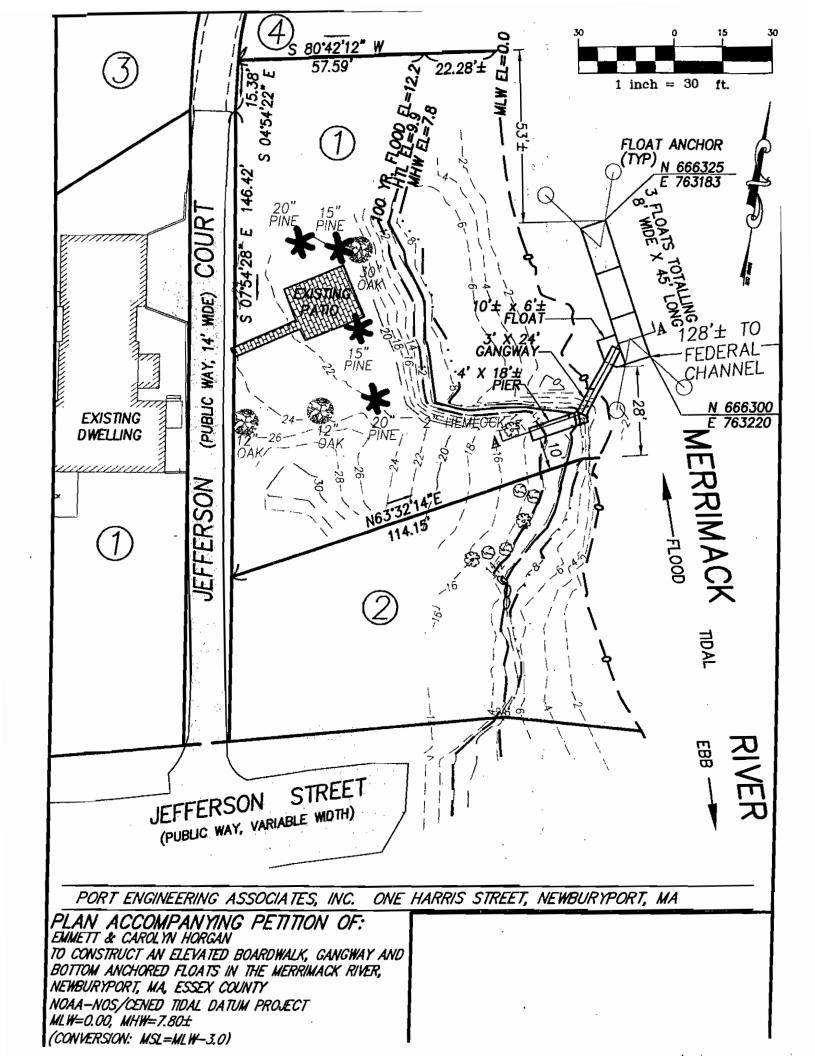
Additional information regarding this application may be obtained by contacting the Waterways Regulation Program at (617) 292-5500. Project plans and documents for this application are on file with the Waterways Regulation Program for public viewing, by appointment only, at the address below. Written comments must be addressed to: Ben Lynch, Program Chief, WRP, One Winter St., 5th fl., Boston, MA 02108.





PLAN ACCOMPANYING PETITION OF:
ENMETT & CAROLYN HORGAN
TO CONSTRUCT AN ELEVATED BOARDWALK, GANGWAY AND
BOTTOM ANCHORED FLOATS IN THE MERRIMACK RIVER,
NEWBURYPORT, MA, ESSEX COUNTY
NOAA-NOS/CENED TIDAL DATUM PROJECT
MLW=0.00, MHW=7.80±

(CONVERSION: MSL=MLW-3.0)



ABUTTER REFERENCES

1

LOCUS REFERENCE
MAP 68 LOT 10
N/F EMMETT & CAROLYN HORGAN
4 JEFFERSON STREET, NEWBURYPORT, MA
E.S.D.R.D. BOOK 25845 PAGE 488

(2)

MAP 68 LOT 14 N/F KIMBERLEY A. DEPIERO, TRUSTEE 2 JEFFERSON STREET REALTY TRUST 2 JEFFERSON STREET, NEWBURYPORT, MA E.S.D.R.D. BOOK 25957 PAGE 218

(3

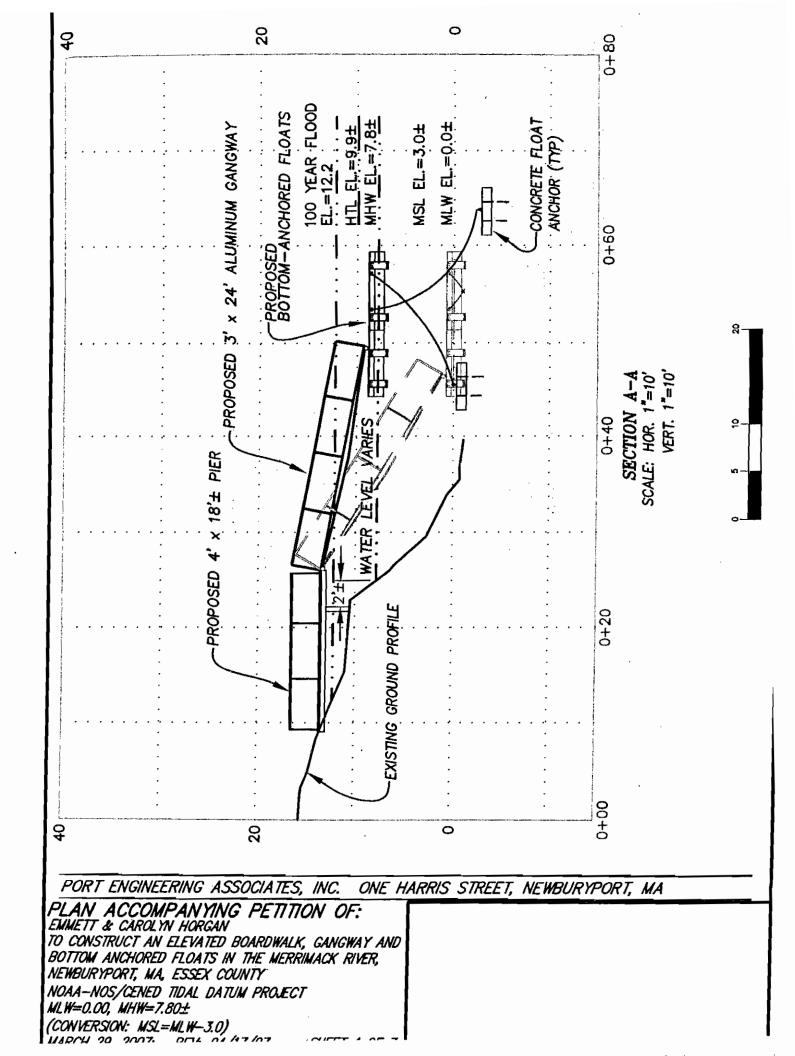
MAP 68 LOT 11 N/F ROBERTA CORCORAN SUZANNE T. HITCHCOCK—BRYANT E.S.D.R.D. BK. 6327 PG. 636

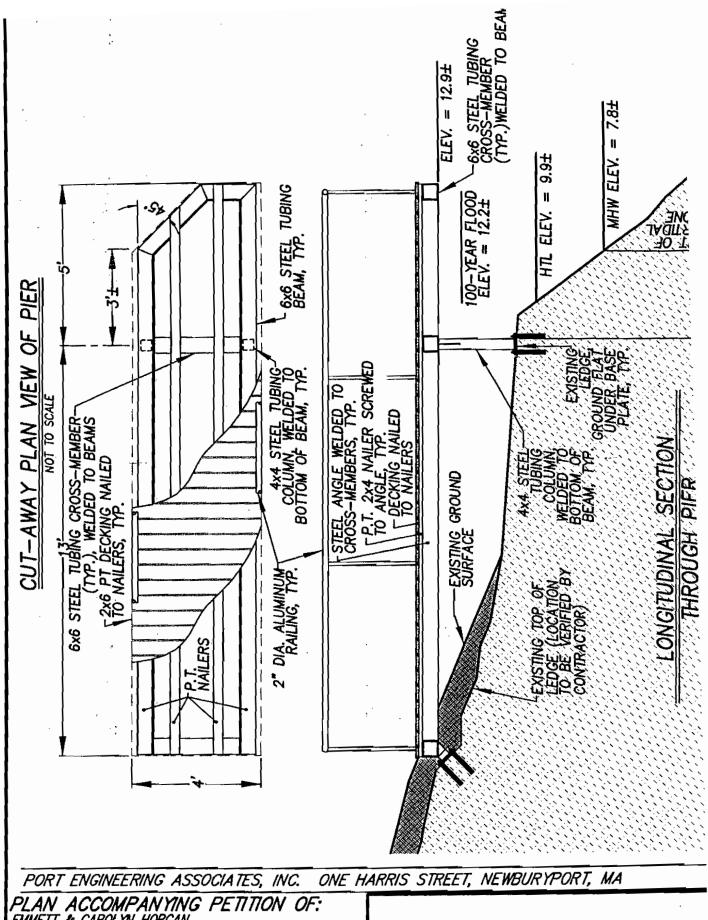
4

MAP 68 LOT 12 N/F ALEXANDRA & GREGORY N. COIR E.S.D.R.D. BK. 18966 PG. 492 SEE PLAN REF. No. 2

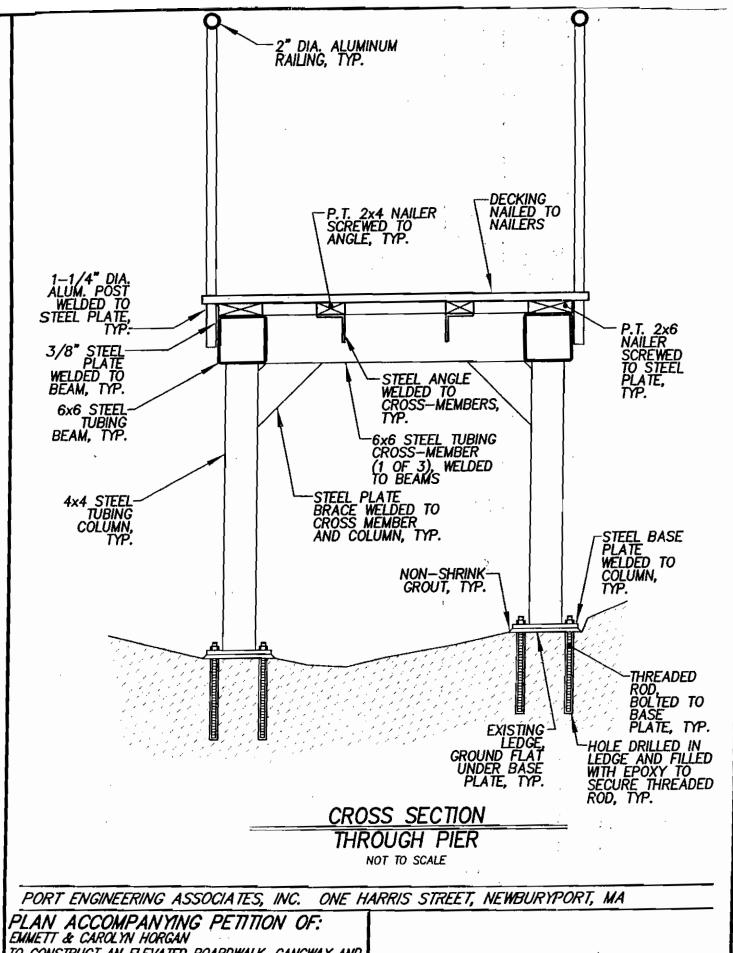
PORT ENGINEERING ASSOCIATES, INC. ONE HARRIS STREET, NEWBURYPORT, MA

PLAN ACCOMPANYING PETITION OF:
EMMETT & CAROLYN HORGAN
TO CONSTRUCT AN ELEVATED BOARDWALK, GANGWAY AND
BOTTOM ANCHORED FLOATS IN THE MERRIMACK RIVER,
NEWBURYPORT, MA, ESSEX COUNTY
NOAA—NOS/CENED TIDAL DATUM PROJECT
MLW=0.00, MHW=7.80±
(CONVERSION: MSL=MLW-3.0)
MARCH 29, 2007; REV: 04/17/07 SHEET 3 OF 7

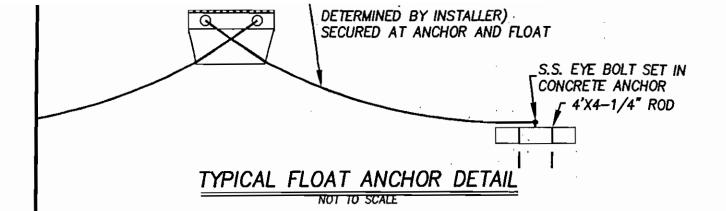




PLAN ACCOMPANYING PETITION OF:
EMMETT & CAROLYN HORGAN
TO CONSTRUCT AN ELEVATED BOARDWALK, GANGWAY AND
BOTTOM ANCHORED FLOATS IN THE MERRIMACK RIVER,
NEWBURYPORT, MA, ESSEX COUNTY
NOAA-NOS/CENED TIDAL DATUM PROJECT
MLW=0.00, MHW=7.80±
(CONVERSION: MSL=MLW-3.0)
MARCH 29, 2007; REV: 04/17/07 SHEET 5 OF 7



PLAN ACCOMPANYING PETITION OF:
EMMETT & CAROLYN HORGAN
TO CONSTRUCT AN ELEVATED BOARDWALK, GANGWAY AND
BOTTOM ANCHORED FLOATS IN THE MERRIMACK RIVER,
NEWBURYPORT, MA, ESSEX COUNTY
NOAA-NOS/CENED TIDAL DATUM PROJECT
MLW=0.00, MHW=7.80±
(CONVERSION: MSI = MI W-30)





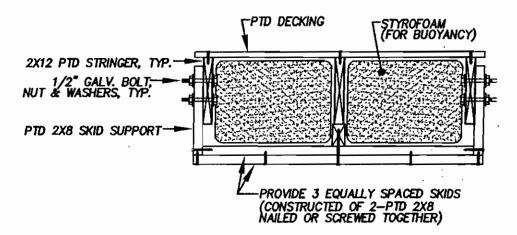
3/4" S.S. BOLT THROUGH 3/8" S.S. TANG, EACH SIDE OF 4x8 DOCK FRAME

5'ø x 12" DEPTH POURED CONCRETE ANCHOR WITH REINFORCED 3/4" EYELET AND 4, 4' X 1-1/4" RODS SET INTO RIVER BED

TYPICAL FASTENER DETAIL

NOT TO SCALE

TYPICAL CONCRETE ANCHOR DETAIL NOT TO SCALE



TYPICAL FLOAT CROSS SECTION NOT TO SCALE

PORT ENGINEERING ASSOCIATES, INC. ONE HARRIS STREET, NEWBURYPORT, MA

PLAN ACCOMPANYING PETITION OF: EMMETT & CAROLYN HORGAN TO CONSTRUCT AN ELEVATED BOARDWALK, GANGWAY AND BOTTOM ANCHORED FLOATS IN THE MERRIMACK RIVER. NEWBURYPORT, MA, ESSEX COUNTY Noaa-nos/cened tidal datum project -MLW=0.00, MHW=7.80± (CONVERSION: MSL=MLW-3.0) MARCH 29, 2007; REV: 04/17/07 SHEET 7 OF 7